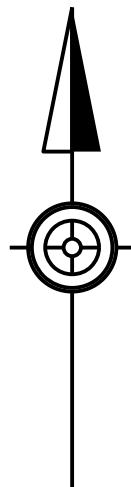
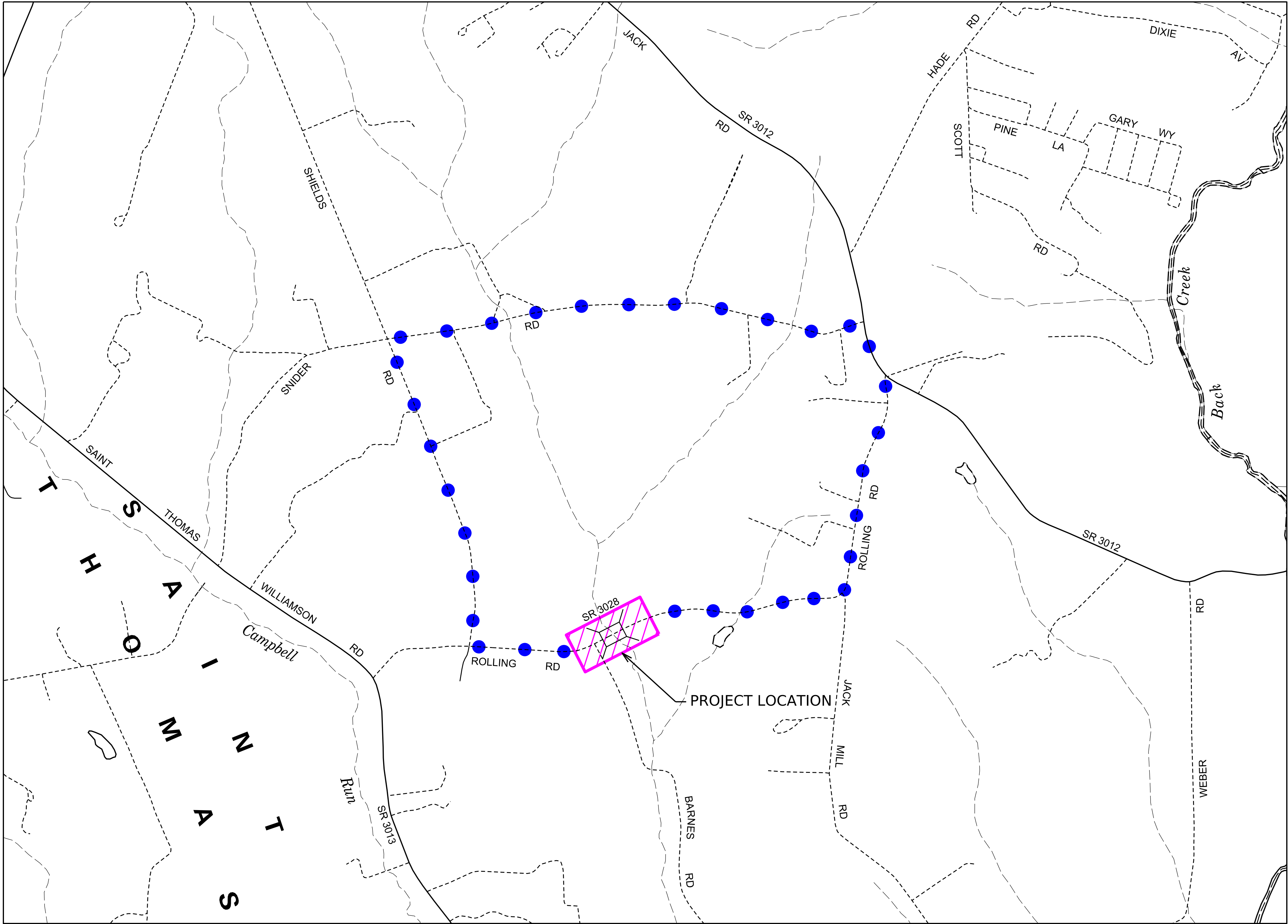


OPERATOR: SCOTTTPA  
FILE NAME: pw:///cdmsmith-az02-pw.bentley.com:pw\_ext/Documents/118912/281727/10 Transportation/02 Engineering Services/01 Roadway/18 - SR 3028 (Rolling Rd)/10 BIM\_CADD/01 Presentations/SR3028\_PublicDetourPlan.dgn  
PLOTTED: 5-JUN-2025 11:32

D-9012 CADD (02-90) REVISED (06-18)



DISTRICT	COUNTY	ROUTE	SECTION	SHEET		
8-0	FRANKLIN	3028	007	OF		
SAINT THOMAS TOWNSHIP						
REV NO	REVISIONS			DATE	BY	APPD


LEGEND

- PROJECT WORK AREA
- TOWNSHIP ROAD
- STATE HIGHWAY
- DETOUR ROUTE
- STATE ROUTE NO.
- STREAMS/CREEKS

SR 3028 (ROLLING ROAD) PRELIMINARY DETOUR PLAN

DETOUR LENGTH = 3.2 MILES

SCALE



PREPARED BY:

**CDM  
Smith**

3605 Vartan Way, Suite 202  
Harrisburg, PA 17110  
Tel: (717) 541-4001